

MPAs in Muan wetland [muan county]

Population: 88,660 Person

Status of Muan County **Area** : **450.3** km²

Industrial Structure:
Primary 53%, second 11%, Tertiary 36%

Budgets: 5,291hundred million

Sea Area: 199.5 km², Length of Coastline: 229.55km

MPAs in Muan wetland [muan county]

Overview of assign

- Designation : MPA in Muan wetland

- Date: 2001.12.28

- Location : hyenkyong, heaje sub county

- Area: 42km²

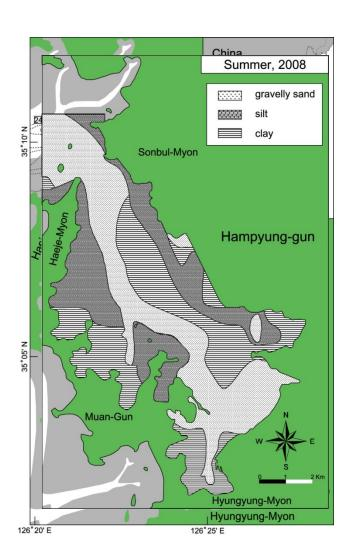
-Characteristic

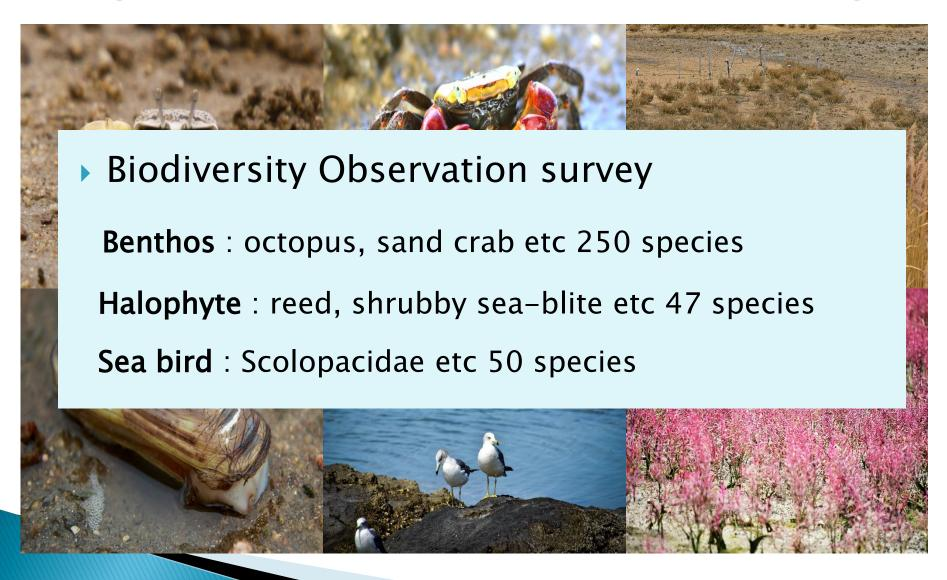
Ramsar site No. 1732 : 2008.1.14

Provincial Park of Muan wetland: 2008.6.8



- Sediment Characteristics
 - Half closed bay
- Average of tidal range : 3m~6m
- Sediment distribution : gravel, mud, sand






Culture diversity (fishing and food)

Fishing culture

Food culture





Status of Muan Eocological Mudflat Science Museum

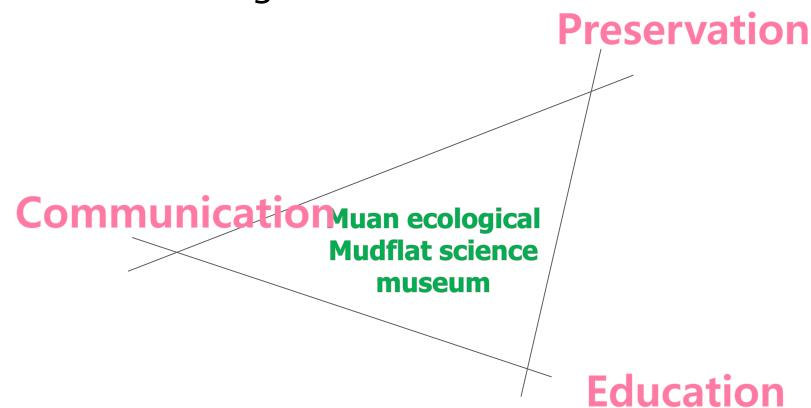
- Location : haeje-myeon, Muan-county, Rok

- Area: 58,104 m²

- Facility: Visitor center, Ecological park etc.



Network of Regional center



Preservation

이곳은 멸종위기종 **흰 발농게** 서식지입니다.

갯벌생태체험 및 갯벌 휴식년제 출입제한 안내

갯벌생태체험 제한구역이오니 정해진 갯벌체험장(갯벌탐방로 좌측)을 이용해 주시기 바립니다.

조 무안생태갯벌사업소



Ecological Monitoring



Ecological Monitoring

Benthos 2species

Birds 10species




Visitor center

Total floor area 3,378m² / 90 items



Visitor center

Total floor area 3,378m² / 90 items



Communication





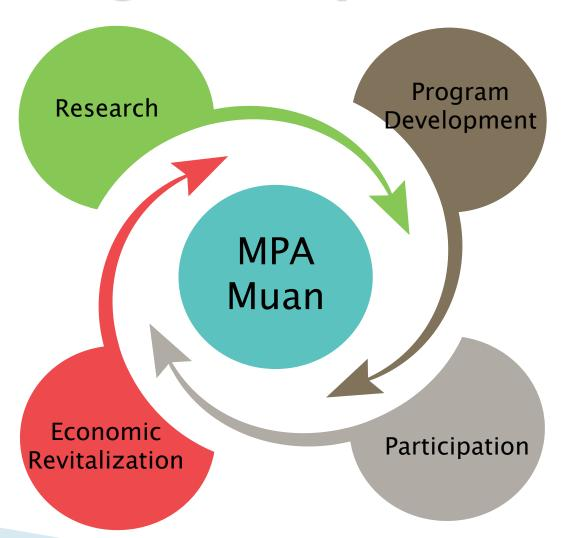




Education program



Promising Perspective



THANK YOU